## John Reid Consultancy Services Ltd Case Study – Spring 2006

## Services:

Consultancy

Business requirements

**Needs Analysis** 

Achieving 'Best Value'

RMMS

**UKPMS** 

Asset Management

<u>Surveys</u>

Procurement

Tendering

Supervision

Project Management

Data Processing

Reports

Presentations

Systems

Specification

Best Use

Management

**New Solutions** 

Training

Related to any of the above

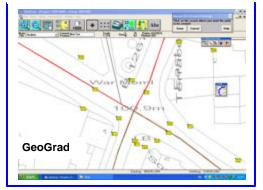
Redcar & Cleveland Borough Council Inventory Survey

Redcar & Cleveland Highways Services

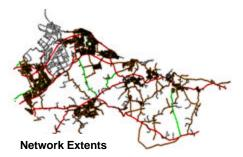
"Working together to provide best value Highways Services"

The Need: Driven by the national requirement to formalize their Asset Management, the Council tasked their joint venture partner (Alfred McAlpine) to collect and quantify a countywide inventory of their highway maintenance assets including gullies, non-illuminated signs and other street furniture. JRCS Ltd were approached to assist with this task and conduct the survey work.

**The Network:** The total length of the network surveyed was 725 kilometers divided into 35 areas. Referencing details were provided as a MapInfo GIS overlay with accompanying street list in Excel.



John Reid Consultancy Services Lt d – 07766 760030 or john@jrcon.co.uk



The nature of the roads covered the total spectrum of urban and rural at all levels from busy high streets to back lanes. For each road, a unique number based on its NSG reference was created and linked to the maps using its Oscar reference. The survey took 3 months to complete.

**Data Collection Software:** The GeoGrad software from Steanne Solutions was used to capture the location of each inventory item. This was done by zooming to the appropriate scale of map and placing the item accurately with a stylus fixing its position by visual reference to points on the map. On lengths of the network with few or no visual features, an in-built

John Reid Consultancy Services Ltd

3 Meadow Road Windermere Cumbria LA23 2EU

PHONE: (+44)15394 42006 (+44)7766 760030

E-MAIL: john @jrcon.co.uk



www.jrcon.co.uk

Principal is John Reid BA (Hons.) FIHT Dip HC&M MIAM

> Member of the Institute of Asset Management

GPS receiver was used to assist the surveyors to fix their location.

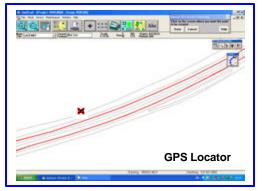
**The System:** The collected data has been fully validated, loaded and passed over to the Council in GeoMaintenance Manager (GeoMM) from JRCS Ltd. The system provides a robust database which enables full data management and which produces maintenance reports, selective listings and quantities.



GeoMM is fully map-enabled and operates efficiently over a local area network or, if desired, on the web.

Aurithed Invertory					Range At Institut
iji.	Concernation Substant Patrice	Centre	Lange and	Analigni	
	Sup Read Making Condition Read Study Condition	784			
문		2991			
È.	Dramage Chaired Performent Charlest These Plane Plane Bus Phatter		UPAN IPAN		
Ê.	Bus Sheller	一语			
8	Pedenter Cessing Bulled Silved	8.6			
Ę.	Bin Traffi Calming	24) 983 (197	-		
М.	Miscellabaros Itaris Fisilitaria	615	-	-	

**Quantified Inventory Report** 



The Future: Now that the Council has full details of the quantity and location of their highway maintenance assets, the next stage is to agree how these will be valued and add the appropriate algorhythms to GeoMM to calculate them. It is expected these will be based on an items condition and related to its initial or replacement value. The mechanism for collecting asset condition still needs to be determined along with procedures for ensuring that the base data is kept up to date as changes to the network occur. Additional existing modules of GeoMM which cover Highway Safety Inspections and Defect Management have been offered to the Council and the further ability to record inventory condition is currently being added to the system. JRCS Ltd is committed to ensuring that GeoMM remains in line with national requirements for Asset Valuation.

Offering independent advice on Highway Assessment Surveys and Systems

